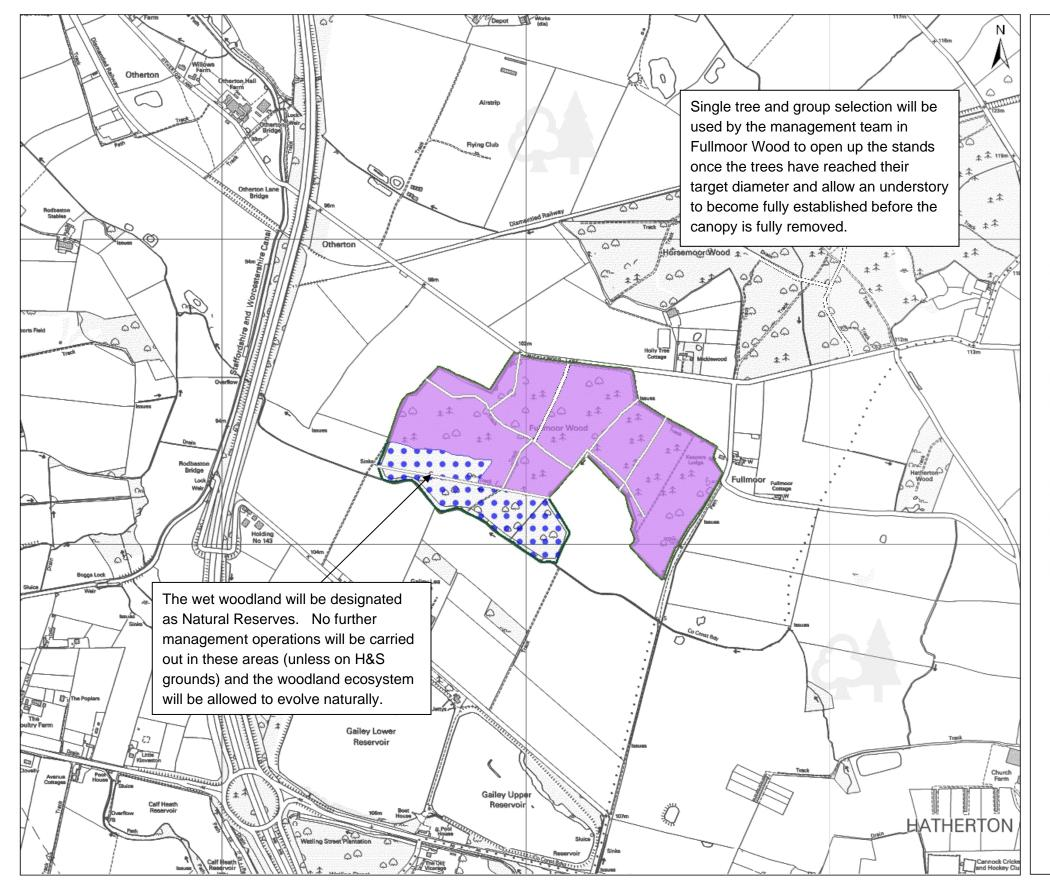
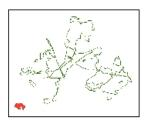
Cannock Chase FP 2014 – 2024





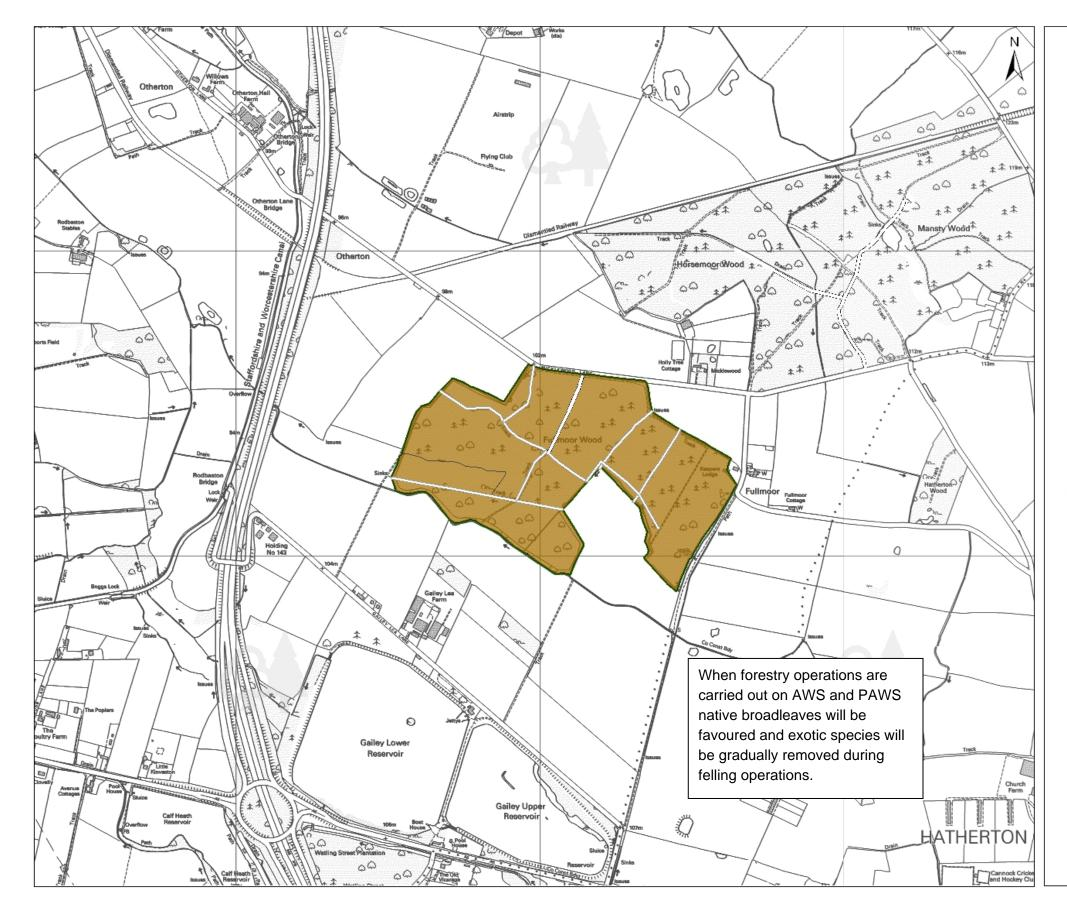
Central Forest District



Felling Period

| Open Ground |
|--|
| 2013- 2016 |
| 2017 - 2021 |
| 2022 - 2026 |
| 2027 - 2031 |
| 2032 - 2036 |
| 2037 - 2041 |
| 2042 - 2046 |
| 2047 - 2051 |
| 2052 - 2056 |
| 2057 - 2061 |
| 2062 - 2099 |
| Continuous Cover System |
| Biological and Natural Reserves |
| —— Roads & Rides |
| 🔲 Management Area |
| |
| Forestry Commission England 1:10,000 scale at A3 |
| Working and an analysis and an |
| This map is based upon Ordnance Survey materials with the permission of Ordnance Survey on behalf of the Controller of Her Majacity's Stationary Office. 6 Gawn Cepy Right: Unauthorized reproduction Infilinges. Grain Cepy Light and may lead a presensition or city presenting. — Penany Commission 1000524(d) |







Central Forest District - C. Intended Land Use - Roads & Rides Open space Conifers Broadleaves Heathlands Management Area Forestry Commission England **1:10,000** scale at A3

