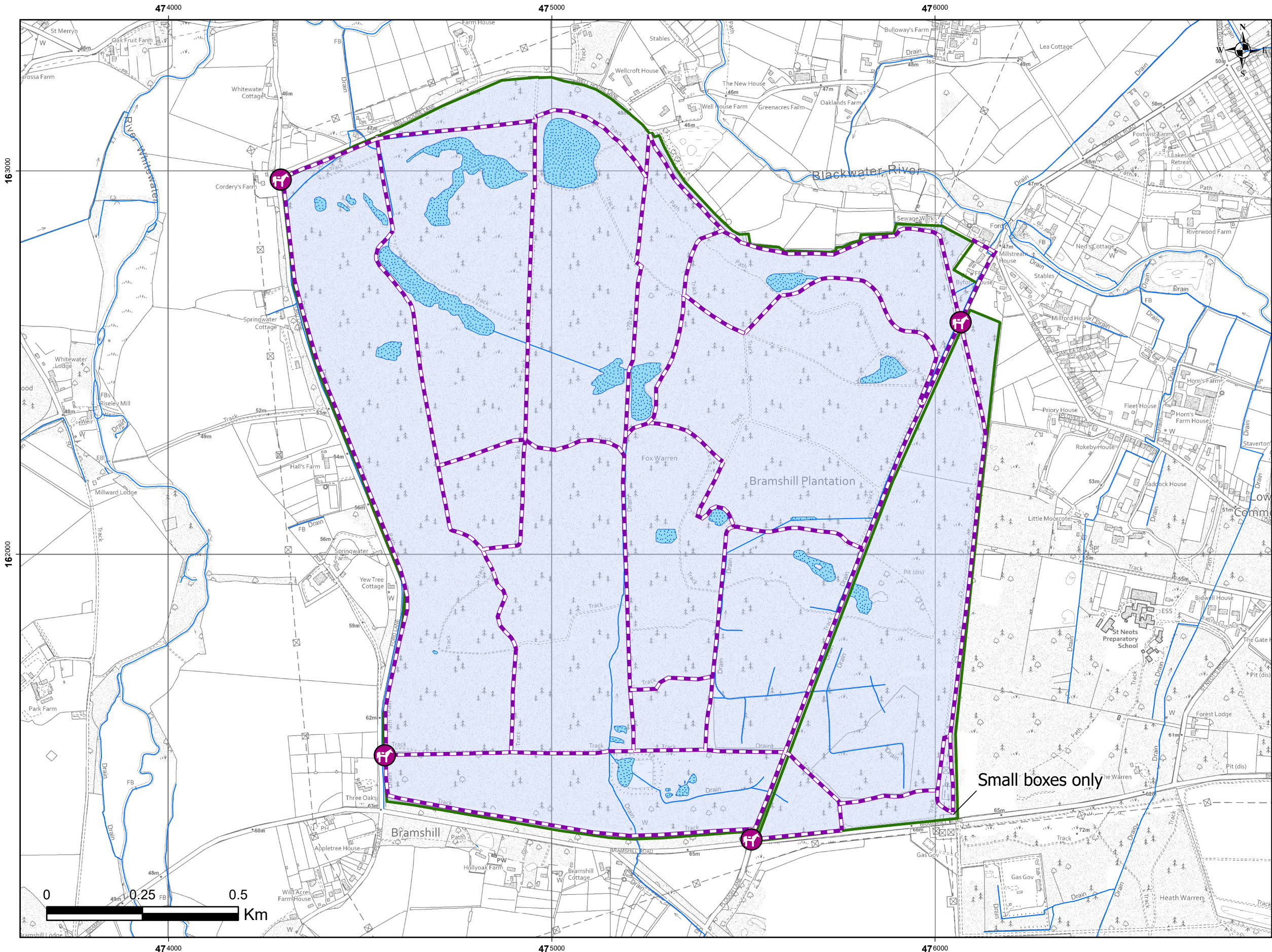


Horse Riding Access Map - Bramshill Common


Scale: 1:10,000 @ A3



Key


 Horse Entrance Points

Access Routes


 Year-Round Access Allowed

 Water Courses

Freehold / Leasehold Status

 Leasehold Land

 Blocks

 Open Water

Map Produced by South England Forest District Planning Team March 2025

© Crown copyright and database right 2025 Ordnance Survey 100021242
© Getmapping Plc and Bluesky International 2025